



### EXPLORING HIGH GRADE GOLD AT FOSTERVILLE

**NOVEMBER 2021** 

CSE: **OZ** 

FSE: **\$600** 

OTCQB: OZBKF

### DISCLAIMER



The Company has entered into an asset purchase agreement with Petratherm Ltd. ("Petratherm"), pursuant to which the Corporation has agreed to acquire certain Victorian gold assets from Petratherm (the "Proposed Transaction"). Completion of the Proposed Transaction is subject to a number of conditions, including the receipt of all necessary regulatory and shareholder approvals. There is no guarantee that the Proposed Transaction will be completed as proposed or at all.

No stock exchange, securities commission or other regulatory authority has approved or disapproved the information contained on this presentation. This presentation is not an offer to purchase securities and does not constitute an offering document under Securities legislation. All information is presented in Canadian dollars unless otherwise stated; as of the date indicated on the front of this presentation. This presentation contains information obtained by the Company from third parties. The Company believes such information to be accurate but has not independently verified such information.

This presentation contains "forward-looking information" concerning the future financial or operating performance of Outback Goldfields Corp. ("Outback" or the "Company") and other statements that express management's expectations or estimates of future developments, circumstances or results. Generally, forward-looking information can be identified by the use of forward-looking terminology such as "seeks", "believes", "anticipates", "plans", "continues", "budget", "scheduled", "estimates", "expects", "forecasts", "intends", "projects", "projects", "proposes", "potential", "targets" and variations of such words and phrases, or by statements that certain actions, events or results "may", "will", "could", "should" or "might" "be taken", "occur" or "be achieved". Forward-looking statements included in this presentation include statements regarding potential mineralization and mineral resources, near-term catalysts, and future plans, strategies and objectives of Outback. While all forward-looking statements involve various risks and uncertainties, these statements are based on certain assumptions that management of Outback believes are reasonable, including that it will be able to obtain financing and on reasonable terms, that its current exploration and other objectives can be achieved, that its exploration and other activities will proceed as expected, that widespread epidemics or pandemic outbreak including the COVID-19 pandemic will have no or minimal impact to Outback's business, that its community and environmental impact procedures will work as anticipated, that general business and economic conditions will not change in a material adverse manner, that Outback will not experience any material accident, labour dispute or failure or shortage of equipment, and that all necessary government approvals for its planned exploration and potential development activities will be obtained in a timely manner and on acceptable terms. There can be no assurance that the forward-looking statements will prove to be accurate and actual results and future events could differ materially from those anticipated in such statements. Important factors that could cause actual results to differ materially from the Outback's expectations include, among others, the actual results of current exploration activities being different than those anticipated by Outback, changes in project parameters as plans continue to be refined, changes in estimated mineral resources, future prices of metals, increased costs of labor, equipment or materials, availability of equipment, failure of equipment to operate as anticipated, accidents, effects of weather and other natural phenomena, risks related to community relations and activities of stakeholders, and delays in obtaining governmental approvals or financing. Although Outback has attempted to identify important factors that could cause actual results to differ materially, there may be other factors that cause results not to be as anticipated, estimated or intended. There can be no assurance that such statements will prove to be accurate as actual results and future events could differ materially from those anticipated in such statements. Accordingly, readers should not place undue reliance on forward-looking statements. Outback does not intend, and expressly disclaims any intention or obligation to, update or revise any forward-looking information or statements whether as a result of new information, future events or otherwise, except as required by law.

Data disclosed in this presentation relating to sampling and drilling results is historical in nature. Neither the Company nor a qualified person has yet verified this data and therefore investors should not place undue reliance on such data. In some cases the data may be unverifiable due to lack of drill core or open-workings. The Company's future exploration work will include verification of the data. The potential quantity and grade of any exploration target in this presentation is conceptual in nature, there has been insufficient exploration to define a mineral resource and it is uncertain if further exploration will result in the exploration target being delineated as a mineral resource. Mineralization hosted on adjacent and/or nearby and/or geologically similar properties is not necessarily indicative of mineralization hosted on the Company's property. The technical information disclosed presentation has been reviewed and approved by Christopher Leslie, P. Geo., a qualified person as defined by National Instrument 43-101.

### INVESTMENT HIGHLIGHTS



### **FOUR STRATEGIC** PROPERTIES IN PROLIFIC **GOLD DISTRICT**

**EXPERIENCED MANAGEMENT TEAM** 

**SIGNIFICANT NEAR-TERM CATALYSTS** 

- Large land package in a jurisdiction that has produced over 80 Moz of Au historically<sup>1</sup>
- Assets located in proximity of Kirkland Lake Gold's Fosterville Mine
- High-grade, low-cost mining district
- Experienced Board and Management team with a track record creating shareholder value
- Following path of previous success
- Attractive entry point in high value potential assets
- Focused work program with near term catalysts

#### Sources:

1. Combination of alluvial and reef production, Geoscience Victoria Special Publication, Phillips, 2010.

### **MANAGEMENT & BOARD**





#### **CRAIG PARRY** CHAIRMAN

Geologist, an experienced executive, and a member of the Australasian Institute of Mining and Metallurgy (AusIMM). Over fifteen years of mineral exploration experience in gold, petroleum, diamonds, iron ore, copper, coal and uranium. Mr. Parry holds a Honours Degree in Applied Geology from the University of New South Wales. Mr. Parry is the Chairman of Vizsla Resources, Skeena Resources, Outback Goldfields and Goldbull Resources.



#### **OTA HALLY CFO & DIRECTOR**

Chartered Professional Accountant and a Chartered Financial Analyst with broad experience in executive level financial management positions across multiple industries. Formerly with Yamana Gold, Endeavour Mining and Pan American Silver.



#### LOUIS ARCHAMBEAULT DIRECTOR

Engineer by profession, B.Eng in Mining and Mineral Engineering and an M.Eng in Mineral Economics and Artificial Intelligence, both from McGill University. Currently VP Corporate Development at Orezone and formerly with Goldcorp and CIBC.



#### **CHRIS DONALDSON** CEO & DIRECTOR

Experienced executive with 25 years focus on capital markets, government and community relationships. Formerly director of Corporate Development with Western Copper and Gold (TSX and NYSE American listed company).



#### **PENNY JASKI** DIRECTOR (Outback Goldfields Australia)

Penny Jaski, B.Sc (Public Relations and Politics) has over 20 years' experience in community and stakeholder relations and government affairs, including 15 years in mining with Rio Tinto. Penny has worked as a community relations officer across several municipalities in Western Australia, as well as worked with a number of indigenous communities in the Goldfields and Western Desert regions. Penny has worked for Rio Tinto numerous across exploration projects in Western and South Australia as Manager of Community.



#### **ERIC ZAUNSCHERB** DIRECTOR

Eric Zaunscherb is a Canadian geologist with over thirty years of experience as a mining analyst. He has enjoyed working in Toronto, Vancouver, and London, learning best practices in capital markets and seeing hundreds of exploration, development and mining projects globally.

### **TECHNICAL TEAM LEADERS**





#### **PETER REID - Australia**

Peter Reid is a geologist and founder of ASX listed Petratherm ("PTR"). Peter is chiefly responsible for the sourcing and acquisition of the four key Victorian assets (now owned by Outback Goldfields). Peter has strong exploration credentials having worked initially for the Regional Geological Survey of South Australia and later with Minotaur Resources. This included being involved in the discovery of the world class Prominent Hill Cu-Au deposit that was subsequently sold to OZ Minerals. During this time he generated a portfolio of nickel projects, and aided the spin out of a successful IPO, Mithril Resources, from Minotaur.



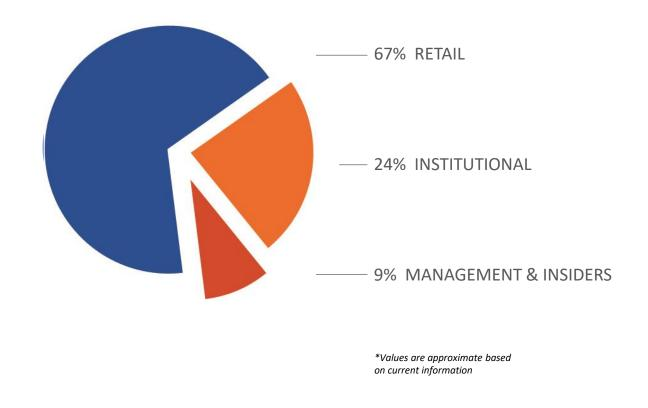
#### **CHRISTOPHER LESLIE - Canada**

Christopher is an economic geologist with over 13 years of experience in mineral exploration primarily focused on the discovery and advancement of gold deposits. He was most recently Vice President Exploration for Tower Resources Ltd., where he assembled and helped advance a portfolio of gold projects throughout British Columbia. Prior to joining Tower, Mr. Leslie was Senior Project Geologist for Richfield Ventures Corp. where he was an integral member of the discovery team at the Blackwater Gold project where he supervised the exploration and initial resource delineation drill programs that lead to the most recent mineral reserve estimate of 8.2 Moz gold. Prior to Richfield, Mr. Leslie was involved in mineral exploration and government geoscience, working on numerous deposit styles both in grassroots exploration and in production. He is currently finishing his Ph.D. at the Centre for Ore Deposit and Earth Sciences (CODES) at the University of Tasmania. He has an M.Sc. in geological sciences from the University of British Columbia and a B.Sc. in geological sciences from the University of Alberta. Mr. Leslie is a registered Professional Geoscientist with Engineers & Geoscientists British Columbia.

# CAPITAL AND SHARE STRUCTURE



As of Nov 1, 2021	
Shares Outstanding	58,370,530
Warrants (\$1.50)	10,256,150
Options	5,695,000
Fully Diluted	74,321,680
Share Price	\$0.285
Market Capitalization	~C\$17 million
Cash on Hand (*Q3 financials)	C\$8.5 million



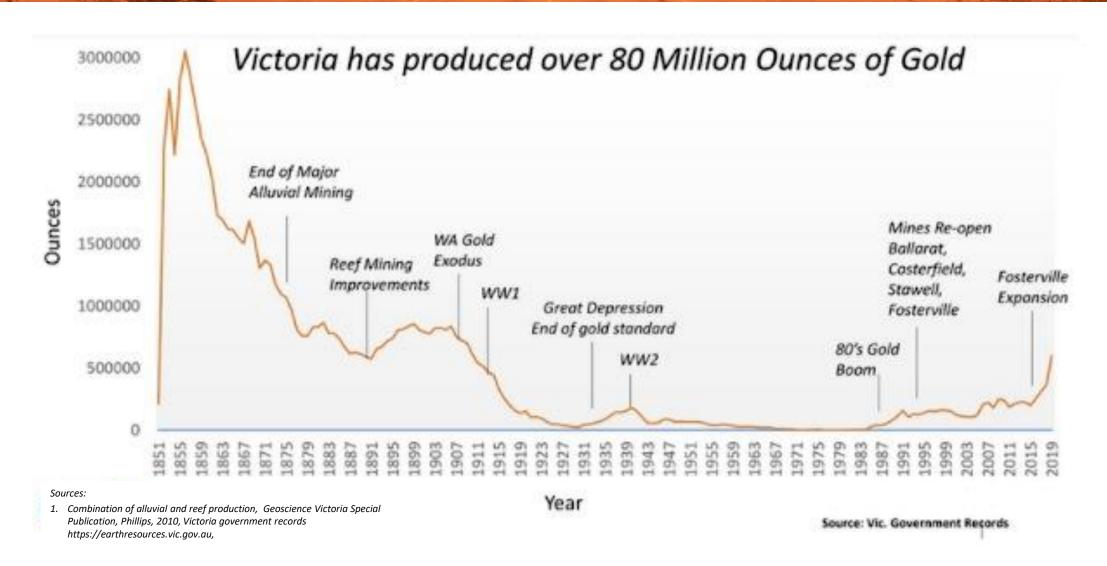
## **JURISDICTION**





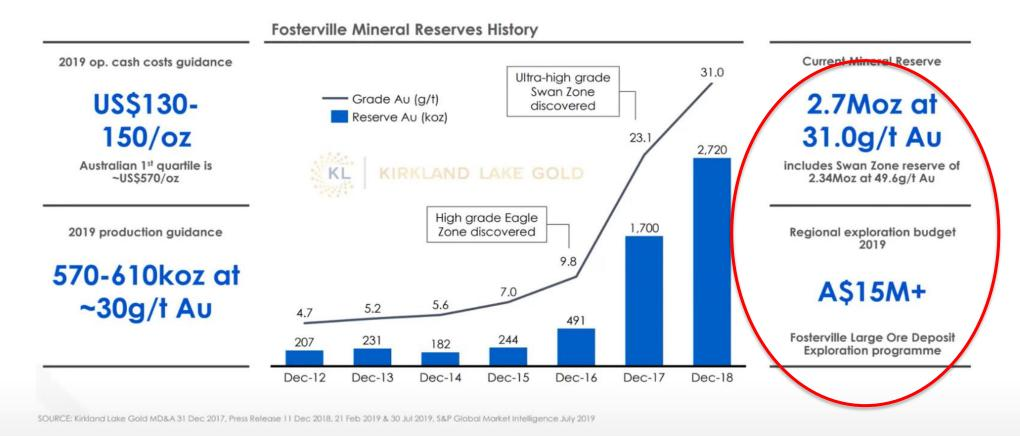
### HISTORY OF REGION





### **FOSTERVILLE MINE**





 Kirkland Lake's Fosterville has placed the district back on the global map thanks to bonanza gold grades and ultra-low production costs

Source: Figure Kirkland Lake (klgold.com); New Releases 11 Dec. 2018, 21 Feb. 2019 and 30 Jul. 2019; NI-43-101 Technical Report filed April 1st, 2019 (sedar.com)

### **PROJECTS**



### FOUR KEY ASSETS IN HIGHLY PROSPECTIVE FOSTERVILLE GOLD DISTRICT

#### Bendigo (Historic production)<sup>3</sup>

22 Moz Au produced from reef mines

#### Castlemaine (Historic production) <sup>5</sup>

1.0 Moz Au produced from reef mines

4.6 Moz Au produced from alluvial

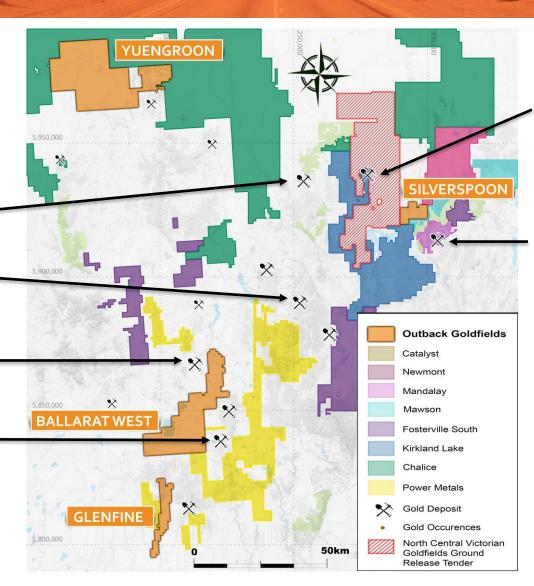
#### Clunes (Historic production)<sup>3</sup>

1.3 Moz produced from reef mines

#### **Ballarat (Historic production)**

1.6 Moz Au @ 9.0 g/t Au produced from reef mines<sup>4</sup>

11.6 Moz Au produced from alluvial<sup>3</sup>



#### Fosterville (Kirkland Lake Gold)<sup>1</sup>

2.1 Moz Au @ 21.8 g/t Au (P&P Mineral reserves)

2.1 Moz Au @ 5.3 g/t Au (M&I Mineral resources)\*

#### Costerfield (Mandalay Resources)<sup>2</sup>

0.35 Moz Au @ 9.6 g/t Au (M&I Mineral resources)

#### Sources:

- 1. Kirkland Lake Gold website (Klgold.com), Dec. 31, 2019 Reserve statement
- 2. Mandalay Resources website (mandalayresources.com), March 30, 2020 NI 43-101 sedar.com
- 3. Geoscience Victoria Special Publication, Phillips, 2010.
- 4. Independent QP Report for the Ballarat Mine, Aug. 28, 2020, LionGold Corp.
- 5. GSV Report 121, Willman et al., 2002

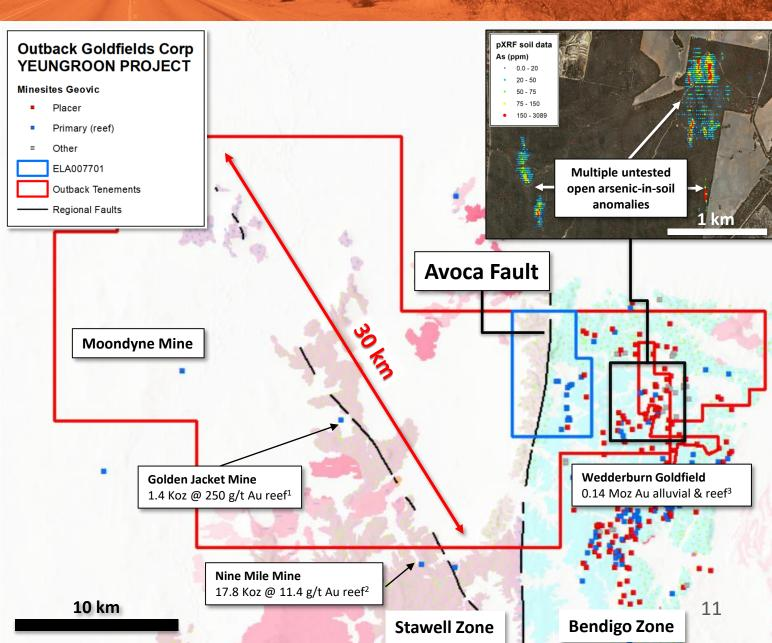
CSE:OZ | outbackgoldfields.com

10

### YEUNGROON



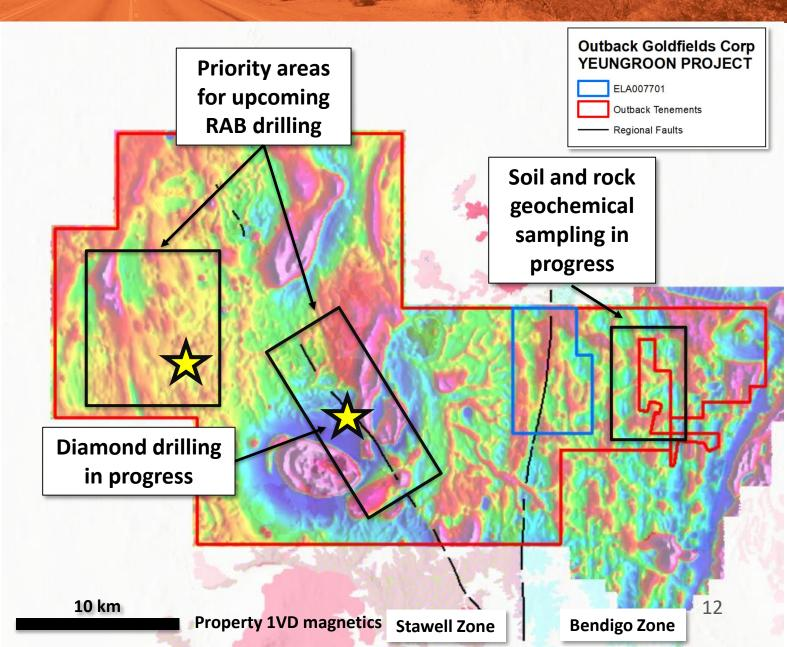
- Property covers a prospective belt of Stawell and Bendigo zone rocks separated by the northtrending Avoca fault and associated splays.
- West side is centered on 30 km northwest trending Golden Jacket Fault, host to local highgrade gold mineralization
- High-grade mineralization (250 g/t Au\*)
   previously mined at the Golden Jacket mine
   remains open in all directions.
- Numerous open-ended, north-trending arsenicin-soil anomalies at Wedderburn (east side) are untested and represent priority targets.
- Property expanded by recent license application – strategically located along prospective Avoca fault
- 1. VICMINE ID 373410
- Edwards et al., 2001, Wedderburn 1:100,000 map area geological report, Geological Survey of Victoria Report 122, 118 p.
- Bibby, L.M., and Moore, D.H., 1998, Charlton 1:100,000 map area geological report, Geological Survey of Victoria Report 116, 95 p.



## YEUNGROON – PHASE 1 PROGRAM



- A property-scale high-resolution airborne magnetic survey has been flown and a full interpretation has been completed.
- 85 km² LiDAR survey over the Wedderburn area has been completed and data is guiding rock and soil sampling.
- Soil and rock geochemical surveys at
   Wedderburn are ongoing expanding historic grids.
- Diamond drill program at Golden Jacket is underway – designed to test high-grade gold mineralization continuity below and along strike from historic underground workings.
- Large rotary air-blast (RAB) program is set commence in early September — east-west traverses are designed to test the bedrock associated with geophysical targets below postmineralization cover rocks.



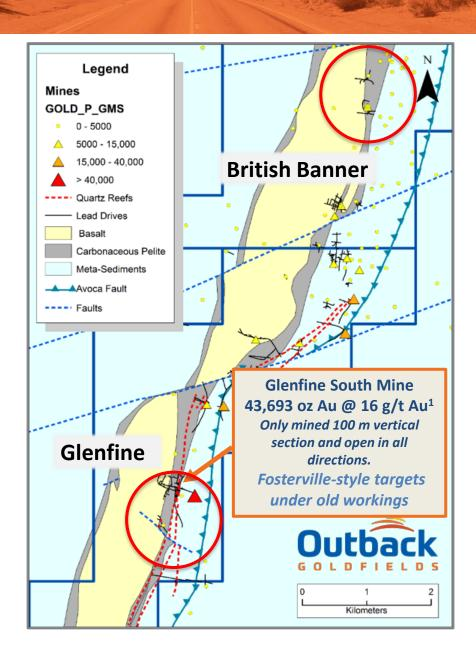
## **GLENFINE PROJECT**



- 4,000 metres drill program underway targeting high-grade gold mineralization at two priority targets.
- An advanced 96 km<sup>2</sup> exploration project with documented Ballarat style reef Au and Stawell style basalt contact Au mineralisation.
- Property centered on a 20 km trend of highly prospective yet underexplored geology with numerous documented reefhosted gold occurrences (e.g., Glenfine and British Banner)

#### Sources:

- 1. VICMINE Report GSR-94 (Finlay and Douglas, 1992)
- PTR ASX Announcement 08/07/2020; summary in EL5344 Annual Report (July 25<sup>th</sup>, 2018) and EL5434 Annual Report (October 28<sup>th</sup>, 2016)



Selected drill intercepts from the British Banner Prospect<sup>2</sup>

CCD01 - **3.8m @ 9.0 g/t** Au from 265.7m incl. **1.3m @ 23.4 g/t** Au **3.2m @ 4.1 g/t** Au from 327.4m incl. **0.7m @ 13.4 g/t** Au

PDF036 - **0.9m @ 3.3 g/t** Au from 313.1m incl. **0.6m @ 22.8 g/t** Au

CCD04 -2.1m @ 4.0 g/t Au from 206.8m

Selected drill intercepts from the Glenfine Reef 2 Prospect<sup>2</sup>

PFD031 - **3.1m** @ **3.6g/t** Au from 98.8m incl. **0.9m** @ **9.2g/t** Au **3.8m** @ **5.7g/t** Au from 106m incl. **0.8m** @ **21.0g/t** Au

PFD005 - 1.2m @ 11.4g/t Au from 152.3m

PFD016 - **1.3m @ 7.0g/t** Au from 221.9m incl. **0.7m @ 11.5g/t** Au

## **BALLARAT WEST**



- 45,000-hectare project adjacent to major goldfields – Ballarat, Clunes and Creswick with historic Au production totally 17.3 Moz Au<sup>1</sup>.
- Widespread deep lead mines covering most of the tenement suggests potential for local reef-hosted gold mineralization.
- Local reef occurrences (e.g., Mitchells and Grassies) where Ordovician rocks are exposed through widespread cover. Targets have not seen any modern exploration
- Prospecting and soil-grids across areas of known prospective and mineralized
   Ordovician rocks to generate drill targets
- Finlay, I.S. and Douglas, P.M., 1992, Ballarat Mines and Deep Leads, Geological Survey Report 94
- 2. reported in: Hughes, M.J., 1998, EL4053 Annual Report for the Period ending 5 March 1998
- 3. reported in: Horwood, D.J., 2011, EL4943 Annual report for the Period ending 31 December 2011
- 4. Phillips, G.N., 2010, Geoscience Victoria Special Publication, 54 p.
- 5. reported in: Independent QP Report for the Ballarat Mine, Aug. 28, 2020, LionGold Corp. 137 p.

**BALLARAT WEST PROJECT** Minesites Geovic **Clunes Goldfield** 1.3 Moz Au reef<sup>2</sup> **Creswick Goldfield** 2.5 Moz Au alluvial<sup>3</sup> = = Avoca Fault trace Regional Faults ..... Deep leads Road **Bendigo Zone Outback Tenements Avoca Fault Ballarat Goldfield** 1.6 Moz Au @ 9.0 g/t Au reef<sup>5</sup> 11.6 Moz Au alluvial<sup>4</sup> Stawell Zone Grassies **Mitchells Linton Goldfield Haddon Goldfield** 10 km 0.25 Moz Au alluvial<sup>1</sup>

**Outback Goldfields Corp** 

# GLENFINE SOUTH - INITIAL RESULTS



### Highlights of first 3 drill holes

- Drilling tested for mineralization continuity along strike between the Glenfine South Mine and the Reef 2 targets
- Initial results from Reef 2 demonstrate strong continuity of vein-hosted gold mineralization over 100 metres down-dip in Reef 2:
  - 17.3 metres at 2.66 g/t gold including
     1.30 metres at 10.65 g/t gold and 0.8
     m at 9.31 g/t gold (OGA0005).
  - Visible Gold observed in OGA0005 at 148.5m down hole.
  - 5.1 metres at 2.90 g/t gold including
     0.3 metres at 15.02 g/t gold
     (OGA0004).

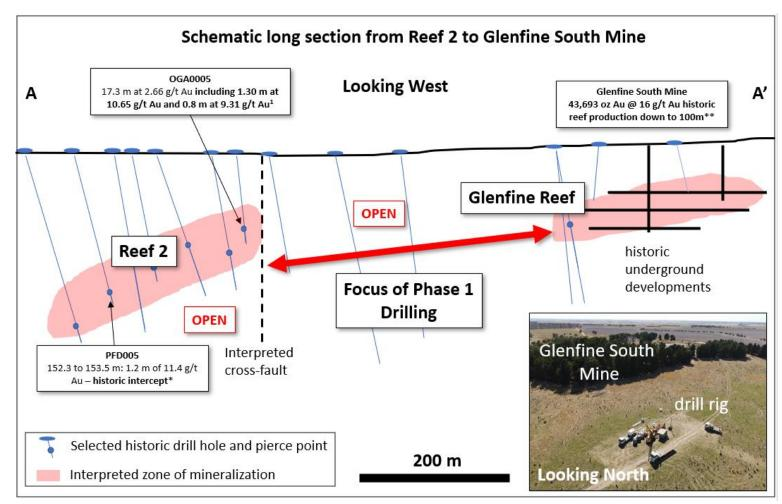


Figure 1: Schematic long-section from the southern Reef 2 prospect to the northern Glenfine South mine showing the priority target area. \*Figures for illustrative purposes only.

### SILVER SPOON



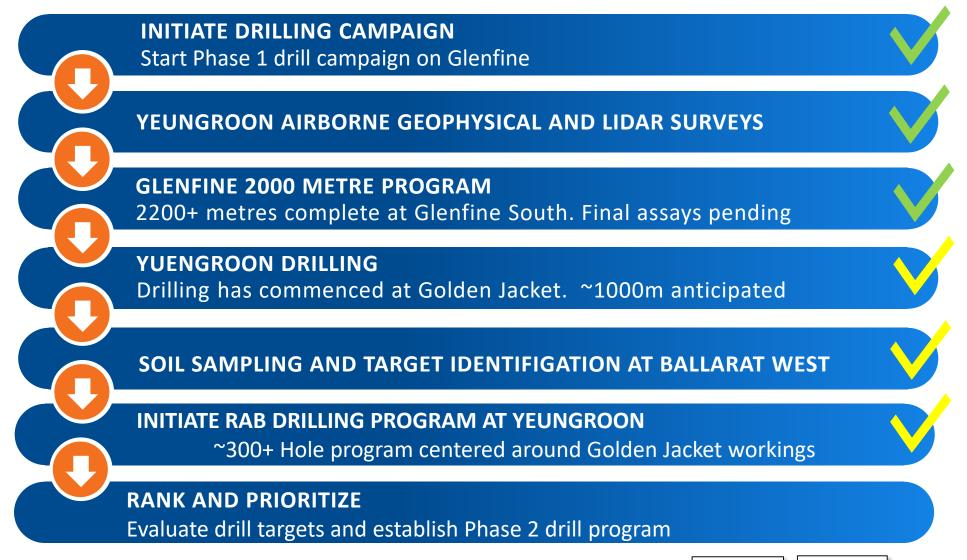
- Adjacent to Kirkland Lake, Newmont, and the Northcentral auction block
- Crosbie prospect 900m X 300m footprint As-in-soil anomaly<sup>1</sup> has yet to be systematically drill tested
- Geological mapping, prospecting, soil geochemical surveys and ground-based geophysical surveys (magnetics and gravity) are proposed to refine drill targets.

- EL3616 Annual Report (April 3<sup>rd</sup> 2002)
- Kirkland Lake Gold website (Klgold.com), Dec. 31, 2019 Reserve statement
- Mandalay Resources website (mandalayresources.com), March 30, 2020 NI 43-101 sedar.com and
- 4. TSX April 26<sup>th</sup>, 2021 News Release (mandalayresources.com)
- 5. Geoscience Victoria Special Publication, Phillips, 2010.

**Outback Goldfields Corp** SILVERSPOON PROJECT Minesites Geovic Outback Tenement Kirkland Lake Newmont Northcentral Victoria auction block Crosbie Bendigo (Historic production)<sup>5</sup> 22 Moz Au production from reef mines Fosterville (Kirkland Lake Gold)<sup>2</sup> 2.1 Moz Au @ 21.8 g/t Au (P&P Mineral reserves) 2.1 Moz Au @ 5.3 g/t Au (M&I Mineral resources)\* Costerfield (Mandalay Resources)<sup>3</sup> 0.35 Moz Au @ 9.6 g/t Au (M&I Mineral resources) 426.7 g/t Au over 0.77 m Shepherd Zone (Mandalay Resources)4 426.7 g/t Au over 0.77 m (BC193) 23.6 g/t Au over 6.27 m (BC187) 20 km 460.5 g/t Au over 0.11 me (BC176)

## FINAL PHASE 1 ACTIVITIES



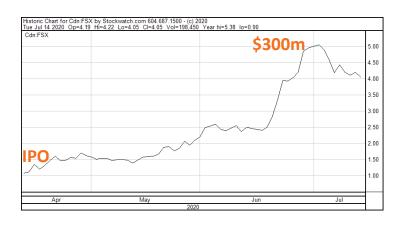


## PEER MARKET PERFORMANCE



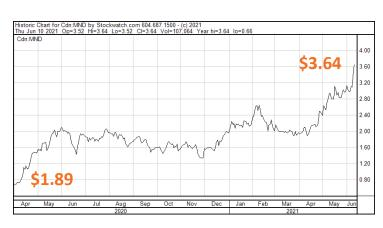
#### VICTORIA: RECENT EXPLORATION HAS GENERATED SIGNIFICANT VALUE AMONGST PEERS

# Fosterville South Exploration Ltd. (FSX)



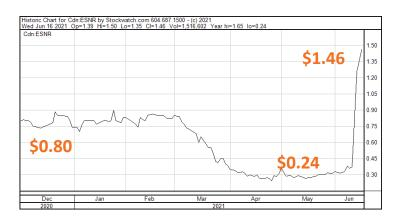
- From IPO to \$300m Market Cap
- Gold hit \$2000+

# **Mandalay Resources Corporation (MND)**



- ~ 0.77m @ 427 g/t
- ~ 6m @ 24 g/t

# E79 Resources Corp. (ESNR)



- Up ~ 240% on discovery news
- ~ 11m @ 160 g/t

<sup>\*</sup>Stock prices and results taken from publicly available information. Graphs and notes are for illustrative purposes only.

### POTENTIAL UPSIDE

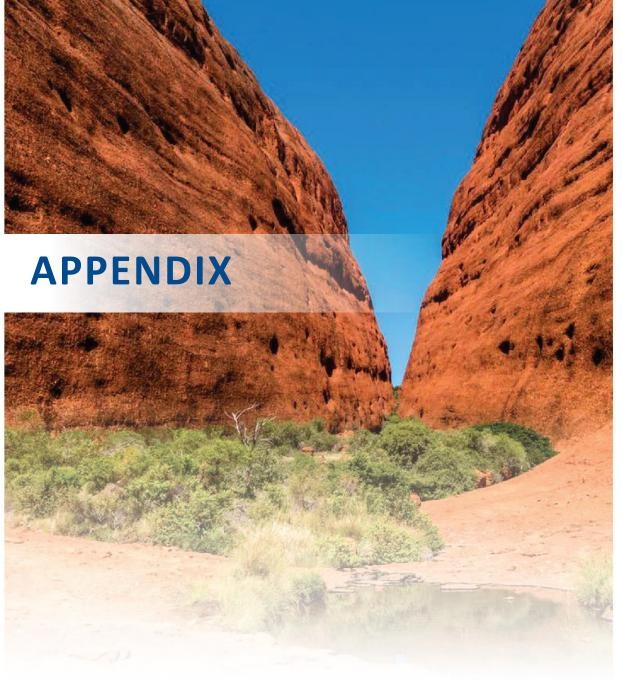


### FOUR KEY GOLD PROJECTS WHICH HAVE

**SIGNIFICANT GOLD POTENTIAL DUE TO:** 

- WORLD CLASS GOLD BELT 80 Moz Au gold producing district
- NEW GEOLOGICAL UNDERSTANDING & MODERN MINING TECHNIQUES Mesozonal (Bendigo Style) vs Epizonal (Fosterville Style)
- HOME TO ONE OF THE HIGHEST GRADE & LOWEST COST MINES IN THE WORLD Fosterville (Kirkland Lake) and now Costerfield (Mandalay Bay)
- O4 STAKING RUSH INCLUDING MAJORS SURROUNDING PROJECT
  Newmont, Chalice and "Land under Auction" just purchased by Kirkland Lake
- ONGOING POSITIVE DRILL RESULTS FROM NEIGHBOURING PROJECTS Mandalay Bay, E79, Mawson, Fosterville South, Chalice, Navarre ...





### **GEOLOGY & MINING HISTORY**



- **IN SHORT:** Historically, the Victorian goldfields have been explored for mesozonal (Ballarat style) gold deposits. However, with the discovery of epizonal (Fosterville style) mineralization at the Swan Zone, Fosterville gold mine, a new opportunity has emerged to explore in previously overlooked areas for Fosterville style mineralization.
- **SWAN ZONE:** We now understand that Fosterville style systems can develop extremely high-grade, large, free gold deposits.
- GOLDFIELDS: The Melbourne and Eastern Bendigo zones host almost exclusively all historic Fosterville style gold deposits.
- **OPPORTUNITY:** This has provided insight into a **new** search space for high-grade gold mineralization below historic near-surface gold targets. Outback Goldfields controls a large, prospective tenement package in the Melbourne Zone strategically located near the Fosterville mine with documented gold occurrences.

### **PROJECT HIGHLIGHTS**



### A Rare Opportunity: Underexplored 1100 Hectare Land Position with first mover advantage in the World's Hottest **Gold Exploration District**

#### Yeungroon (PTR 100%)

- ~140 Koz Au historic regional production with shallow reef production recording grades up to 250 g/t Au<sup>4</sup> (Golden Jack mine).
- 6 new high-tenor arsenic-in-soil anomalies have been identified and warrant systematic follow-up<sup>5</sup>
- Area remains relatively untested by drilling

### **Glenfine** (Outback earning up to 80%, by spending \$3M, subject to ROFR)

- Historic reef production of 44 Koz Au in the immediate area<sup>2</sup>
- Mineralized intercepts along strike from historic developments<sup>3</sup>

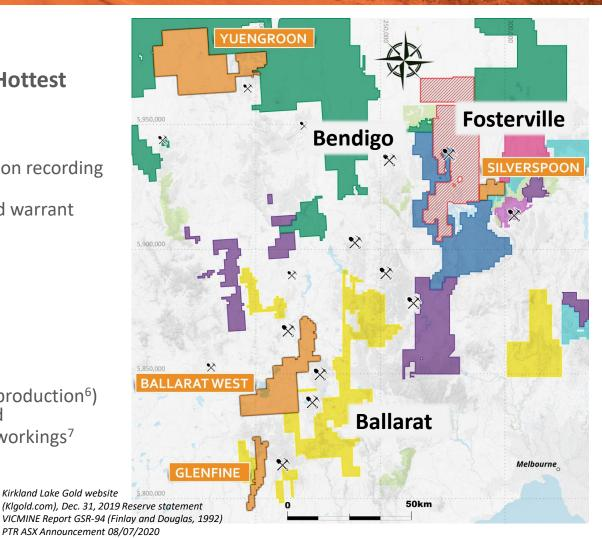
#### Ballarat West (EL 7276 PTR 100%)

- 5 km from- and adjacent to- Ballarat gold mines (+1.6 Moz Au reef production<sup>6</sup>) in major N-S trending structures that parallel the Ballarat host trend
- 600 Koz Au historic production from contained and nearby alluvial workings<sup>7</sup>

### Silver Spoon (EL 6951 -PTR 100%)

- 12 km from Fosterville Gold Mine (2.1 Moz Au @ 21.8 g/t Au<sup>1</sup>)
- Adjacent to Goldfields (NCVG) tender block

- 1. Kirkland Lake Gold website
- 2. VICMINE Report GSR-94 (Finlay and Douglas, 1992)
- 3. PTR ASX Announcement 08/07/2020
- 4. VICMINE Report ID 373410
- 5. PTR ASX Announcement 27/03/2020
- 6. Independent QP Report for the Ballarat Mine, Aug. 28, 2020, LionGold Corp.
- 7. PTR ASX Announcement 19/05/2020, earthresources.vic.gov.au



# **NOTES:**



PAGE INTENTIONALLY BLANK

-

-

-

\_

-

-











#### For more information contact:

info@outbackgoldfields.com

Tel: +1.604.900.0499

www.outbackgoldfields.com

CSE:OZ / FSE: S600 / OTCQB: OZBKF